Thematic Session #2 Harnessing Community in Reconstruction: OpenStreetMap (OSM)

Date: May 5, 2011 Location Geneva, Switzerland

Name: Robert Soden

Organization: Humanitarian OpenStreetMap Team (HOT)



Recovering and Reducing Risks after Natural Disasters











Building a Community Around Data







OpenStreetMap:

Anyone can help.

Anyone can use the data.





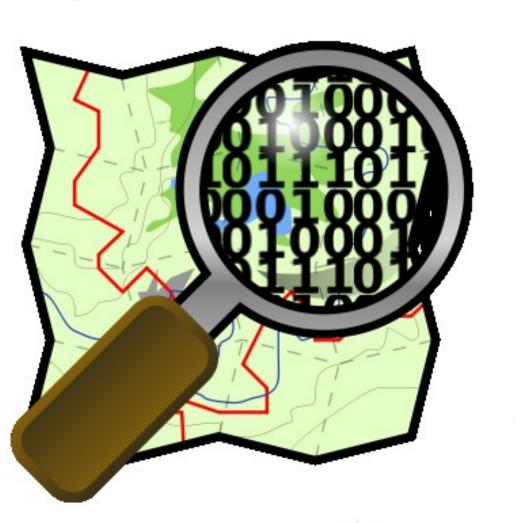
The OSM Community

300,000 + registered users

1,000's of active contributors

Groups in 70+ countries





OpenStreetMap:

Flexible Data Model

Online and Offline Editing Tools

Active Developer Ecosystem



u Prince in OSM, January 2010






OSM after the quake in Haiti

Used on the GPS devices of search and rescue teams

Most key GIS actors in Haiti are using OSM data in their work

Strong connections between the OSM community and OCHA and IOM helped the partnership





The Humanitarian OpenStreetMap Team



An organization working to promote the use of open data and volunteered geographic information within the humanitarian and development contexts

http://hot.openstreetmap.org http://twitter.com/hotosm



OpenStreetMap Trainings






of existing information and Data Modeling

OSM-HDM Ligh	t Assessment Form: Scho	ool	
Surveyor email:			Date:
SCHOOL INFOR General Information			
National Registry Name		Scolar District	
School ID:		Waypoint Number	
Accessibility Details	;		
Air Only	Non-motorized	Motorbike	2 WD Car
4WD < 3.5 MT	Light Truck < 10 MT	Heavy Truck < 20 MT	Truck + Trailer > 20 MT
Contact Details			
Phone (Business):			Fax
Phone (Emergency):		Email	
Address Details		Туре	
Commune:		Ens. primaire - creche - jardin d'enfant	
		Ens. primaire - école primaire	
Communal Section:		Ens. primaire - école maternelle	
		Ens. primaire - groupe scolaire	
Area Name:		Ens. secondaire - Collège	
		Ens. secondaire - Lycée	
Alternate Area Name:		Ens. secondaire - Formation Professionnelle des Adultes (F.P.A.)	







The First Mapping Party in Cite Soleil






Camp Mapping





Cholera Treatment Centers





e OpenStreetMap Community of Haiti

Registered organization in Haiti as of November 2010

Regular monthly meetings

Over 200 members





Beyond Port au Prince





Community Infrastructure



Meetups

Listserves

The Wiki






Mapping Emergency Shelters





Next Steps



Partnerships with Universities

Strengthening connection to government (CNIGS, DPC)

Continuing work with NGOS with long-term commitments in Haiti.



Thank you.

rsoden@worldbank.org

http://gfdrr.org/labs twitter.com/rsoden

